## Caltrans Response to Tree Mortality



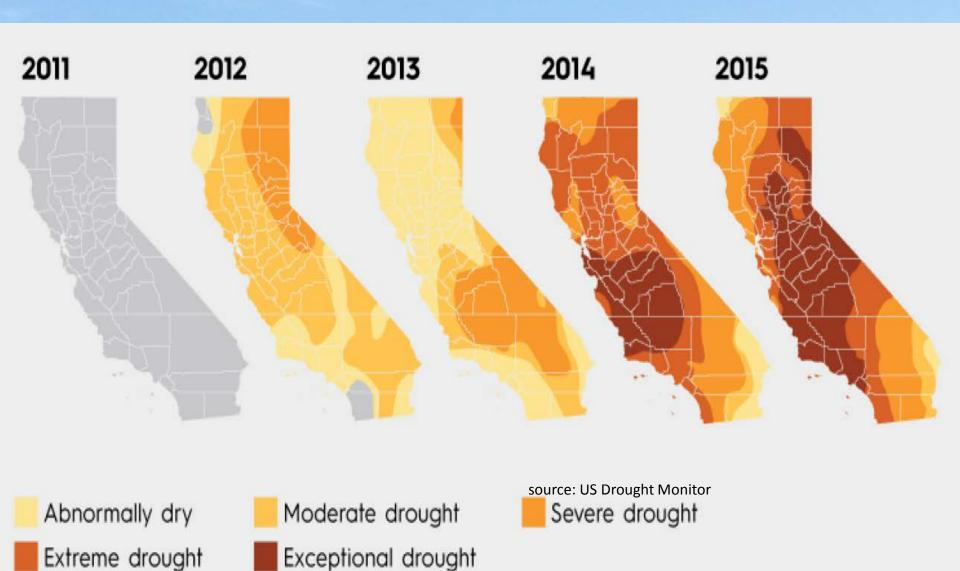
Agenda Tab #26 Item 4.7



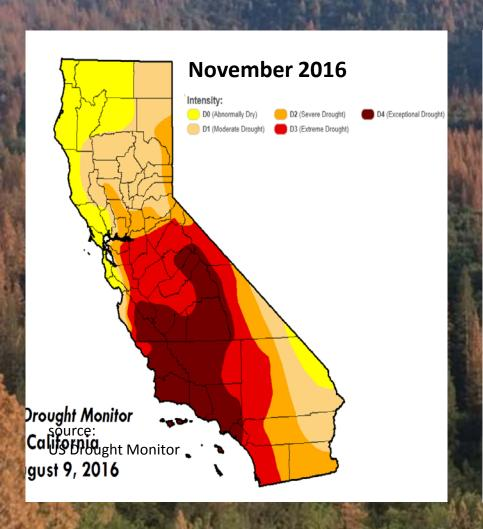


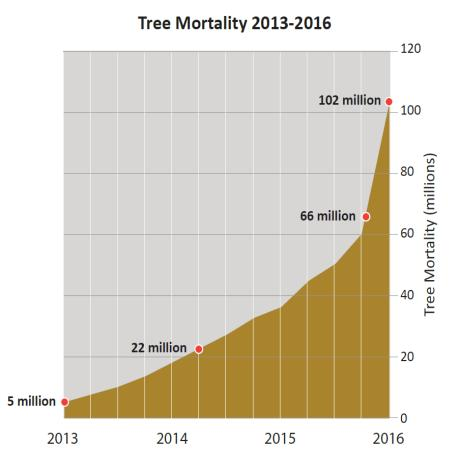
California Transportation Commission Susan Bransen Executive Director

## Tree Mortality Tied to Historic Drought



## Tree Mortality = 102 M






## Tree Mortality

Northern Fresno County





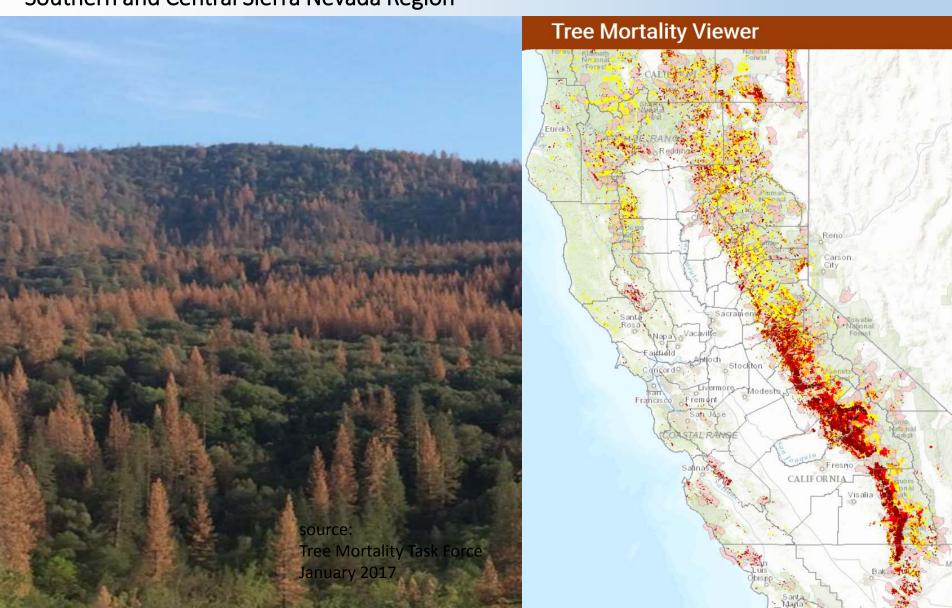
# Governor's Tree Mortality Emergency Proclamation October 25, 2015



"....the tree die-off is of such a scale that it worsens **wildfire risk** across wide regions of the State, presents life safety risks from **falling trees** and worsens the threat of **erosion** across watersheds..."

### **Epidemic Progression**

Southern and Central Sierra Nevada Region



### Tree Mortality Count

102 M Total statewide

source USFS and Cal Fire

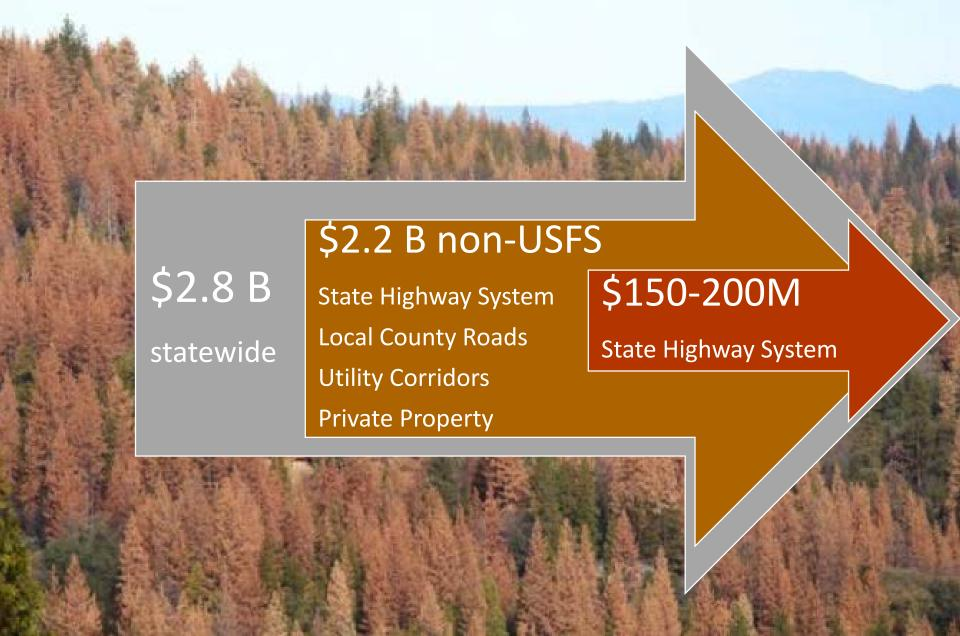
5.5 M High Hazard Trees100,000+ Caltrans R/W

Tier 1 High Hazard Zones expanding northward





#### Tree Removal Estimate





## High Priority

#### **10 Focus Counties**

Kern Tulare Fresno Madera Mariposa Tuolumne Calaveras Amador Eldorado Placer





CURRENT as of 12/31/16
Director's Orders

**26** Emergency Projects

**\$78.8 M** allocated construction capital

Including Supplemental Amendments
into 2016 SHOPP

2 Supplementals approved

District 6 @ \$6.1 M







